

Geographic Information System Intern South Carolina's Department of Natural Resources – LWCD Megan James

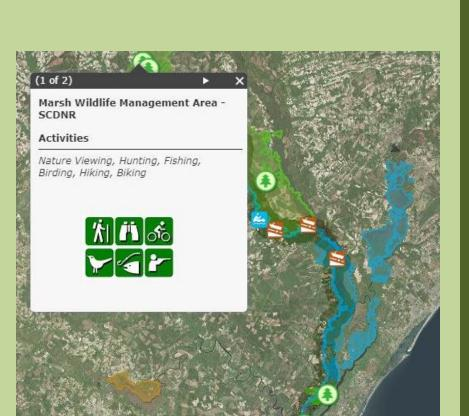


Story Maps

South Carolina Scenic Rivers

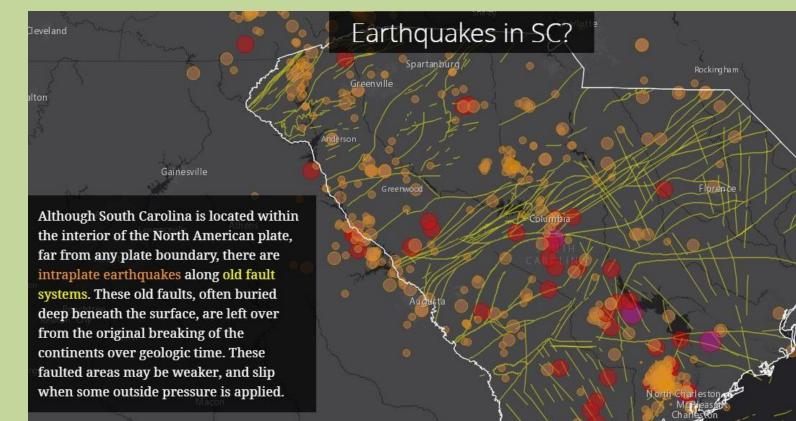


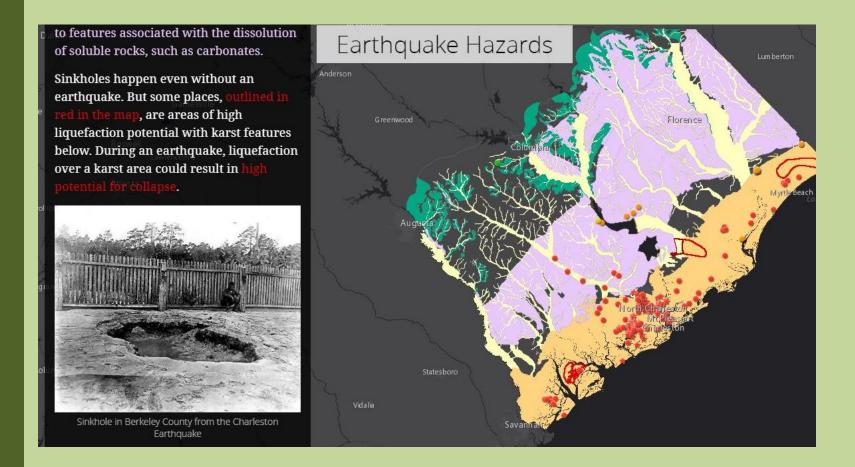
- •Used ArcGIS to create points of interest maps
- •Used ArcMap to create overview maps
- •Used Esri Story Maps to create webpage
- •Tells the history and current use of all ten scenic rivers
- •Highlights parks, boat launches, historic sites, and other points of interest along the rivers



South Carolina Earthquakes

Used ArcGIS to create all maps
Used Esri Story
Maps to create webpage



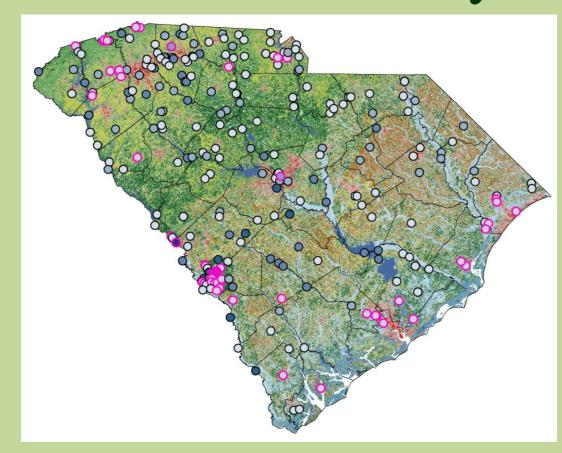


- •Explains why and how earthquakes happen generally and in South Carolina
- •Gives a brief history of the 1886 Charleston earthquake
- •Details hazardous areas in South Carolina
- •Describes ways one can prepare for an earthquake

Other Projects

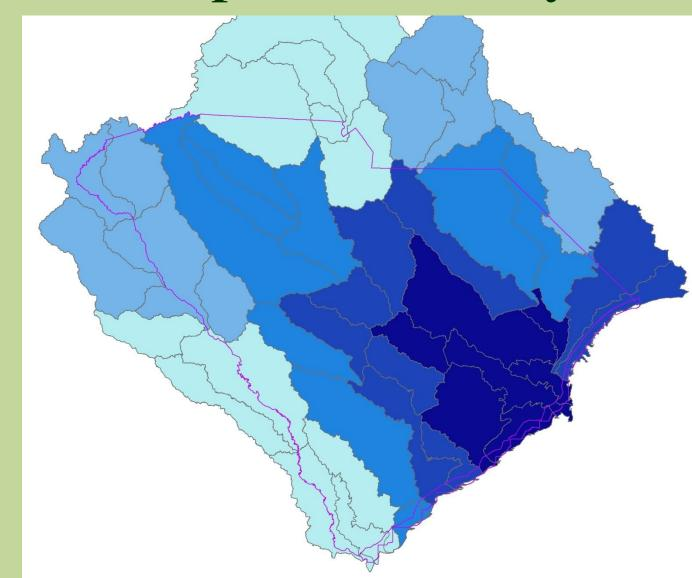
- •Organization of information relating to geological quadrangle maps
- •Compilation of land irrigated in South Carolina

Stream Flow Analysis



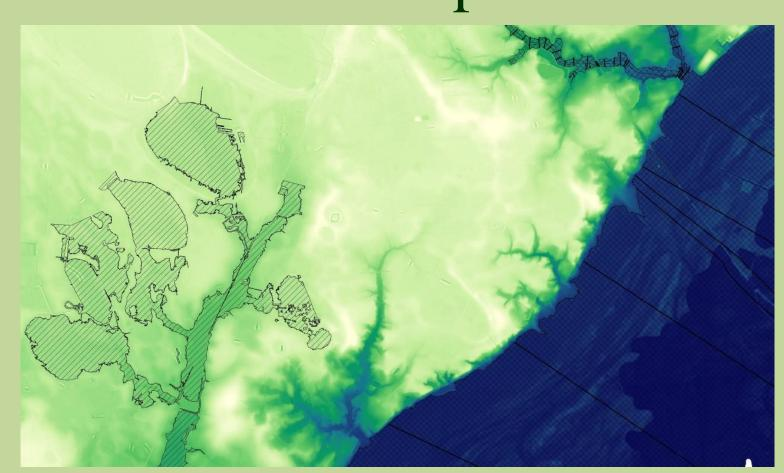
- •Compiled and filtered stream flow data from active and inactive gages to find streams with the highest flow during the dry season, indicating a stronger influence from groundwater aquifers
- •Used ArcMap to plot locations where streams are influenced heavily by groundwater
- •Outlined points are considered to be urban and therefore data may be skewed

Precipitation Analysis



•ArcMap was used to find watersheds that received the most rainfall during the 2015, 2016, and 2018 storms

Floodplain Elevation



- •ArcMap was used to evaluate sites for lowest elevation using LiDAR returns
- •Determined if sites were in FEMA 100-year floodplain

Website Makeover Before



•Updated the hydrology & geology department websites using my training in HTML, CSS, and JavaScript

•Corrected broken links, changed older pictures, and organized content



SC Saltwater Paddling Trail



- •ArcMap was used to input new access points and points of interest along coastal waterways
- •The Paddle SC website was updated to include a new saltwater paddling trail

Acknowledgments

I would like to thank my supervisor, Tanner Arrington, for imparting a fraction of his vast knowledge to me. With his guidance, I have been able to shape skills learned in the classroom and during my internship into ones I will be able to use in my professional career. Thank you, Tanner!