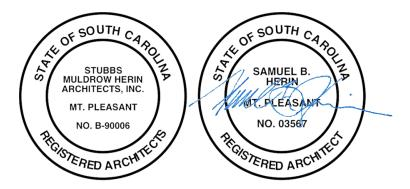


Project Manual: Appendix A Photographs

Contract Documents Historic Horseshoe Wall Restoration Phase 2

State Project No. H27- Z205 SMHa Project Number 1605 April 27, 2016



SMHa

Stubbs Muldrow Herin architects, inc. 400 Hibben Street • Mount Pleasant SC • 29464

Structural Consultant ADC Engineering 7825 Broad River Road, Suite 300, Irmo, SC 29063

Historic Materials Analysis (under separate contract to USC)
Dr. Dennis Brosnan, PhD, PE
Clemson, SC



Segment 1: Ref. Points 1-2
Pendleton St. (Exterior Elevation)



Segment 1: Ref. Points 2-3
Pendleton St. (Exterior Elevation)



Segment 1: Ref. Point 3
Pendleton St. (Exterior Elevation)



Segment 1: Ref. Points 4-5
Pendleton St. (Exterior Elevation)



Segment 2: Ref. Points 6-7
Pendleton St. (Exterior Elevation)



Segment 2: Ref. Points 7-8
Pendleton St. (Exterior Elevation)



Segment 2: Ref. Points 8-9
Pendleton St. (Exterior Elevation)



Segment 2: Ref. Points 9-10
Pendleton St. (Exterior Elevation)



Segment 2: Ref. Points 10-11 Pendleton St. (Exterior Elevation)



Segment 2: Ref. Points 11-12 Pendleton St. (Exterior Elevation)




Segment 2: Ref. Points 12-13 Pendleton St. (Exterior Elevation)




Segment 2: Ref. Points 13-14 Pendleton St. (Exterior Elevation)



Segment 2: Ref. Points 14-15 Pendleton St. (Exterior Elevation)



Segment 2/3: Ref. Points 15-16 Pendleton St. (Exterior Elevation)



Segment 3: Ref. Points 16-17 Pendleton St. (Exterior Elevation)




Segment 3: Ref. Points 17-18
Pendleton St. (Exterior Elevation)




Segment 3: Ref. Points 18-19 Pendleton St. (Exterior Elevation)



Segment 3: Ref. Points 19-20 Pendleton St. (Exterior Elevation)



Segment 3: Ref. Points 20-21 Pendleton St. (Exterior Elevation)



Segment 3: Ref. Point 21
Pendleton St. (Exterior Elevation)



Segment 3: Between Ref. Points 21-22 Pendleton St. (Exterior Elevation)



Segment 3: Ref. Point 22 Pendleton St. (Exterior Elevation)



Segment 3: Ref. Points 22-23 Pendleton St. (Exterior Elevation)



Segment 3: Ref. Points 23-24 Pendleton St. (Exterior Elevation)



Segment 3/4: Ref. Points 24-25 Pendleton St. (Exterior Elevation)



Segment 4: Ref. Points 25-26 Pendleton St. (Exterior Elevation)



Segment 4: Ref. Point 27
Pendleton St. (Exterior Elevation)



Segment 4: Ref. Points 27-28 Pendleton St. (Exterior Elevation)



Segment 4: Ref. Points 28-29 Pendleton St. (Exterior Elevation)



Segment 4: Ref. Points 29-30 Pendleton St. (Exterior Elevation)



Segment 4: Ref. Points 30-31 Pendleton St. (Exterior Elevation)



Segment 4: Ref. Points 31-32 Pendleton St. (Exterior Elevation)



Segment 4: Ref. Points 32-33 Pendleton St. (Exterior Elevation)



Segment 4: Ref. Points 34
Osborne (Exterior Elevation)



Segment 4: Ref. Point 35 Osborne (Exterior Elevation)



Segment 4: Ref. Points 35-36 Osborne (Exterior Elevation)



Segment 4: Ref. Points 36-37 Osborne (Exterior Elevation)



Segment 4: Ref. Point 37-38 Osborne (Exterior Elevation)




Segment 4: Ref. Points 38-39 Osborne (Exterior Elevation)



Segment 5: Ref. Points 40-41 Osborne (Exterior Elevation)



Segment 4: Ref. Points 41-42 Osborne (Exterior Elevation)



Segment 5: Ref. Points 42-43 Osborne (Exterior Elevation)



Segment 5: Ref. Points 43-44 Osborne (Exterior Elevation)



Segment 5: Ref. Points 44-45 Osborne (Exterior Elevation)



Segment 5: Ref. Points 45-46 Osborne (Exterior Elevation)



Segment 5: Ref. Points 46-47 Osborne (Exterior Elevation)



Segment 5: Ref. Points 47-48 Osborne (Exterior Elevation)



Segment 5: Ref. Points 48-49 Osborne (Exterior Elevation)



Segment 5/6: Ref. Points 49-50 Osborne (Exterior Elevation)



Segment 6: Ref. Points 50-51 Osborne (Exterior Elevation)



Segment 6: Ref. Points 51-52 Osborne (Exterior Elevation)



Segment 6: Ref. Points 52-53
Osborne (Exterior Elevation)



Segment 6: Ref. Points 53-54 Osborne (Exterior Elevation)



Segment 6: Ref. Points 54-55 Osborne (Exterior Elevation)



Segment 6: Ref. Points 55-56 Osborne (Exterior Elevation)



Segment 6: Ref. Points 56-57 Osborne (Exterior Elevation)



Segment 6: Ref. Points 57-58 Osborne (Exterior Elevation)



Segment 6: Ref. Points 59-58 Osborne (Exterior Elevation)



Segment 7: Ref. Points 60-61 Currell (Exterior Elevation)



Segment 7: Ref. Points 61-62 Currell (Exterior Elevation)



Segment 7: Ref. Points 62-63 Currell (Exterior Elevation)



Segment 7: Ref. Points 63-64 Currell (Exterior Elevation)



Segment 7: Ref. Points 64-65 Currell (Exterior Elevation)



Segment 7: Ref. Point 65 Currell (Exterior Elevation)



Segment 7: Ref. Point 66 Currell (Exterior Elevation)



Segment 7/8: Ref. Points 66-67 Currell (Exterior Elevation)




Segment 8: Ref. Point 67 Currell (Exterior Elevation)



Segment 8: Ref. Point 68 Currell (Exterior Elevation)



Segment 8: Ref. Point 68 Currell (Exterior Elevation)



Segment 8: Ref. Point 69 Currell (Exterior Elevation)



Segment 8: Ref. Points 69-70 Currell (Exterior Elevation)



Segment 8: Ref. Points 70-71 Currell (Exterior Elevation)



Typical Pier Condition at Segments 7&8

Currell (Exterior Elevation)



Segment 9: Ref. Points 72-73 Currell (Exterior Elevation)



Segment 9: Ref. Points 73
Currell (Exterior Elevation)



Segment 9: Ref. Point 73-74 Currell (Exterior Elevation)




Segment 9: Ref. Point 74 Currell (Exterior Elevation)



Segment 9: Ref. Points 74-75 Currell (Exterior Elevation)



Segment 9: Ref. Points 75-76 Currell (Exterior Elevation)




Segment 9: Ref. Points 76-77 Currell (Exterior Elevation)



Segment 9: Ref. Points 77-78 Currell (Exterior Elevation)



Segment 9: Ref. Points 78-79 Currell (Exterior Elevation)



Segment 10: Ref. Points 79-80 Currell (Exterior Elevation)



Segment 10: Ref. Points 80-81 Currell (Exterior Elevation)



Segment 10: Ref. Points 81-82 Currell (Exterior Elevation)



Segment 10: Ref. Points 82-83 Currell (Exterior Elevation)



Segment 10: Ref. Points 83-84 Currell (Exterior Elevation)



Segment 10: Ref. Points 84-85 Currell (Exterior Elevation)



Currell (Exterior Elevation)



Segment 1: Ref. Point 1
Pendleton St. (Interior Elevation)



Segment 1: Ref. Points 1-2
Pendleton St. (Interior Elevation)



Segment 1: Ref. Points 2-3 Pendleton St. (Interior Elevation)



Segment 1: Ref. Points 3-4
Pendleton St. (Interior Elevation)



Segment 1: Ref. Point 3
Pendleton St. (Interior Elevation)



Segment 1: Ref. Points 3-4
Pendleton St. (Interior Elevation)



Segment 1: Ref. Points 4-5
Pendleton St. (Interior Elevation)




Segment 2: Ref. Point 6
Pendleton St. (Interior Elevation)



Segment 2: Ref. Points 6-7 Pendleton St. (Interior Elevation)



Segment 2: Ref. Points 7-8
Pendleton St. (Interior Elevation)



Segment 2: Ref. Point 8
Pendleton St. (Interior Elevation)



Segment 2: Ref. Point 9
Pendleton St. (Interior Elevation)



Segment 2: Ref. Point 9
Pendleton St. (Interior Elevation)



Segment 2: Ref. Point 10
Pendleton St. (Interior Elevation)



Segment 2: Ref. Points 10-11
Pendleton St. (Interior Elevation)



Segment 2: Ref. Points 11-12 Pendleton St. (Interior Elevation)



Segment 2: Ref. Points 12-13 Pendleton St. (Interior Elevation)



Segment 2: Ref. Points 13-14 Pendleton St. (Interior Elevation)




Segment 2: Ref. Points 14-15 Pendleton St. (Interior Elevation)



Segment 2/3: Ref. Points 15-16 Pendleton St. (Interior Elevation)




Segment 3: Ref. Points 16-17 Pendleton St. (Interior Elevation)



Segment 3: Ref. Point 17
Pendleton St. (Interior Elevation)



Segment 3: Ref. Point 18
Pendleton St. (Interior Elevation)



Segment 3: Ref. Points 18-19 Pendleton St. (Interior Elevation)



Segment 3: Ref. Point 19 Pendleton St. (Interior Elevation)



Segment 3: Ref. Points 20-21 Pendleton St. (Interior Elevation)



Segment 3: Ref. Point 21
Pendleton St. (Interior Elevation)



Segment 3: Between Ref. Points 21-22 Pendleton St. (Interior Elevation)



Segment 3: Ref. Point 22 Pendleton St. (Interior Elevation)



Segment 3: Ref. Point 22 Pendleton St. (Interior Elevation)



Segment 3: Ref. Point 23 Pendleton St. (Interior Elevation)



Segment 3: Ref. Points 23-24 Pendleton St. (Interior Elevation)



Segment 3: Ref. Point 24
Pendleton St. (Interior Elevation)



Segment 2: Ref. Points 15-6 Pendleton St. (Interior Elevation)



Segment 2: Between Ref. Points 14-15 Pendleton St. (Interior Elevation)



Segment 2: Ref. Point 9
Pendleton St. (Interior Elevation)



Segment 4: Ref. Point 25 Pendleton St. (Interior Elevation)



Segment 4: Ref. Points 25-26 Pendleton St. (Interior Elevation)



Segment 4: Ref. Points 26-27 Pendleton St. (Interior Elevation)



Segment 4: Ref. Point 28
Pendleton St. (Interior Elevation)



Segment 4: Ref. Point 29
Pendleton St. (Interior Elevation)



Segment 4: Ref. Point 29 Pendleton St. (Interior Elevation)



Segment 4: Ref. Point 30 Pendleton St. (Interior Elevation)



Segment 4: Ref. Point 30 Pendleton St. (Interior Elevation)



Segment 4: Ref. Points 30-31 Pendleton St. (Interior Elevation)



Segment 4: Ref. Points 31-32 Pendleton St. (Interior Elevation)



Segment 4: Ref. Points 32-33
Osborne (Interior Elevation), Pendleton St.
(Interior Elevation)



Segment 4: Ref. Points 34-35 Osborne (Interior Elevation)



Segment 4: Ref. Points 35-36 Osborne (Interior Elevation)



Segment 4: Ref. Points 36-37 Osborne (Interior Elevation)



Segment 4: Ref. Point 37
Osborne (Interior Elevation)



Segment 4: Ref. Points 37-38 Osborne (Interior Elevation)




Segment 4: Ref. Points 38-39 Pendleton St. (Interior Elevation)



Segment 4: Ref. Points 38-39 Pendleton St. (Interior Elevation)



Secion 5: Ref. Points 40-41 Osborne (Interior Elevation)



Section 5: Ref. Point 41
Osborne (Interior Elevation)



Section 5: Ref. Point 42
Osborne (Interior Elevation)



Section 5: Ref. Point 42
Osborne (Interior Elevation)



Section 5: Ref. Point 43
Osborne (Interior Elevation)



Section 5: Ref. Point 43
Osborne (Interior Elevation)



Section 5: Ref. Point 44
Osborne (Interior Elevation)



Section 5: Ref. Point 44
Osborne (Interior Elevation)



Section 5: Ref. Point 45
Osborne (Interior Elevation)



Section 5: Ref. Point 45
Osborne (Interior Elevation)




Section 5: Between Ref. Points 45-46
Osborne (Interior Elevation)



Section 5: Ref. Point 46
Osborne (Interior Elevation)



Section 5: Ref. Points 46-47 Osborne (Interior Elevation)



Section 5: Ref. Point 47
Osborne (Interior Elevation)



Section 5: Ref. Point 48
Osborne (Interior Elevation)



Section 5: Ref. Points 48-49 Osborne (Interior Elevation)



Section 5: Ref. Point 49
Osborne (Interior Elevation)



Section 6: Ref. Point 50
Osborne (Interior Elevation)



Section 6: Ref. Points 50-51 Osborne (Interior Elevation)



Section 6: Between Ref. Points 51-52
Osborne (Interior Elevation)



Section 6: Ref. Point 52
Osborne (Interior Elevation)




Section 6: Ref. Point 52
Osborne (Interior Elevation)



Section 6: Ref. Points 53-54 Osborne (Interior Elevation)



Section 6: Ref. Point 53
Osborne (Interior Elevation)



Section 6: Ref. Point 54
Osborne (Interior Elevation)



Section 6: Ref. Point 54
Osborne (Interior Elevation)



Section 6: Ref. Point 55 Osborne (Interior Elevation)



Section 6: Ref. Points 55-56 Osborne (Interior Elevation)



Section 6: Ref. Points 56-57 Osborne (Interior Elevation)



Section 6: Ref. Point 57
Osborne (Interior Elevation)



Section 6: Ref. Point 57
Osborne (Interior Elevation)



Section 6: Ref. Point 58
Osborne (Interior Elevation)



Section 6: Ref. Point 59
Osborne (Interior Elevation)



Section 7: Ref. Point 60 Currell (Interior Elevation)



Section 7: Ref. Points 61-62



Section 7: Between Ref. Points 62-63
Osborne (Interior Elevation)



Section 7: Ref. Point 63
Currell (Interior Elevation)



Section 7: Between Ref. Points 63-64 Currell (Exterior Elevation)



Section 7: Ref. Points 64-65 Currell (Interior Elevation)



Section 7: Between Ref. Points 65-66 Currell (Interior Elevation)



Section 7: Ref. Point 66 Currell (Interior Elevation)



Section 7: Ref. Point 66
Currell (Interior Elevation)



Section 7/8: Between Ref. Points 66-67 Currell (Interior Elevation)



Section 8: Ref. Point 67
Currell (Interior Elevation)



Section 8: Ref. Point 67 Currell (Interior Elevation)



Section 8: Between Ref. Points 67-68



Section 8: Ref. Point 68
Currell (Interior Elevation)



Section 8: Ref. Point 68 Currell (Interior Elevation)



Section 8: Ref. Point 69 Currell (Interior Elevation)



Section 8: Ref. Points 69 Currell (Exterior Elevation)



Section 8: Ref. Points 70-71 Currell (Interior Elevation)



Section 9: Ref. Point 72 Currell (Interior Elevation)



Section 9: Ref. Point 73 Currell (Interior Elevation)



Section 9: Between Ref. Points 73-74 Currell (Interior Elevation)



Section 9: Between Ref. Points 73-74 Currell (Interior Elevation)



Section 9: Between Ref. Points 73-74

Currell (Interior Elevation)



Section 9: Ref. Point 74
Currell (Interior Elevation)



Section 9: Ref. Point 74
Currell (Interior Elevation)



Section 9: Between Ref. Point 74-75 Currell (Interior Elevation)



Section 9: Ref. Point 75 Currell (Interior Elevation)



Section 9: Ref. Point 75 Currell (Interior Elevation)



Section 9: Between Ref. Point 75-76 Currell (Interior Elevation)



Section 9: Ref. Point 76 Currell (Interior Elevation)



Section 9: Ref. Point 76 Currell (Interior Elevation)



Section 9: Between Ref. Point 76-77 Currell (Interior Elevation)



Section 9: Ref. Point 77

Currell (Interior Elevation)



Section 9: Ref. Point 77 Currell (Interior Elevation)



Section 9: Ref. Point 77-78

Currell (Interior Elevation)



Section 9: Ref. Point 78
Currell (Interior Elevation)



Section 9/10: Ref. Points 78-79 Currell (Interior Elevation)



Section 9/10: Ref. Point 79 Currell (Interior Elevation)



Section 10: Ref. Point 80 Currell (Interior Elevation)



Section 10: Ref. Point 81 Currell (Interior Elevation)



Section 10: Ref. Points 81-82 Currell (Interior Elevation)



Section 10: Ref. Point 82 Currell (Interior Elevation)



Section 10: Ref. Point 84 Currell (Interior Elevation)



Section 10: Ref. Points 84-85 Currell (Interior Elevation)